

OCTN Webinar

December 1, 2016

Rob Soczka, Executive Director, Helping Hands Irena Pozgaj-Jones, Program Supervisor, County of Simcoe

Presentation Overview



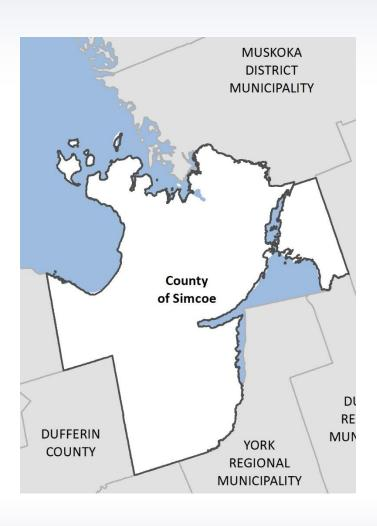
- Background
 - Setting the Simcoe County Context
 - Community Transportation Committee
- Community Transportation Pilot Grant Program
- Community Transportation Link (CT Link)
- Lessons Learned
- Next Steps





Setting the Context: Transportation in Simcoe County





Key characteristics:

- Large geographic area
- Urban/rural diversity
- Significant population growth
- Aging population
- Service delivery challenges
- Transportation options:
 - Public transit (limited)
 - Community-based transportation
 - Private operators
 - Personal vehicle

Community Transportation in Simcoe County



- Community-based service providers
- Fee-for-service or operational funding
- Large geographic area
- Heavy reliance on volunteers





Background: Community Transportation Committee SIMCOL



- The Community Transportation Committee was established in 2012 as part of the Care Connections strategy
- Purpose: Inform and advise on a consistent and coordinated transportation system to improve timely, efficient, & seamless access to health and community services
- Diverse membership
- Key activities:
 - Environmental scan
 - 3-phased community research survey
 - Value Stream Mapping exercise



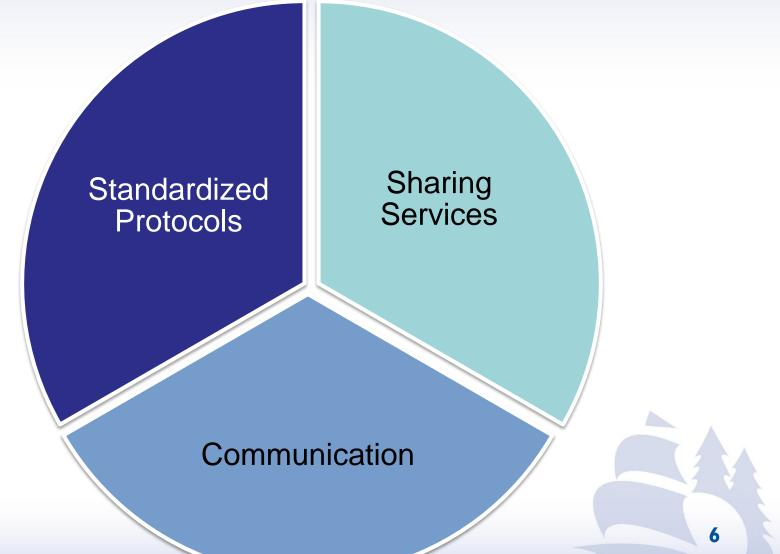






Value Stream Mapping Exercise





Community Transportation Pilot Grant Program: Project Opportunity



- One-time project funding from the Ministry of Transportation to support local community transportation initiatives
- The MTO's Grant Program recognizes that:
 - Community transportation extends beyond public transit services
 - Many (rural) communities are dependent on community organizations, such as health service or social service agencies, or volunteer organizations, for transportation
- 2-year project: April 1, 2015 to March 31, 2017



Community Transportation Pilot Grant Program: 3 Objectives



Improve mobility options

For individuals without their own transportation including seniors, people with disabilities, students, etc.

Build capacity

To better meet local transportation demand, especially in areas without conventional or specialized transit service due to population size or density

Create networks

Coordinating community transportation service, leveraging existing services, and pooling resources



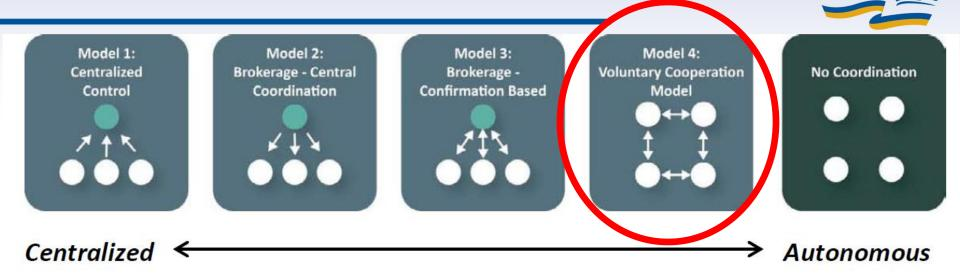
CT Link Project Team



- Helping Hands (Orillia)
- Canadian Red Cross (Simcoe/Muskoka)
- Community Reach (Midland)
- Barrie Area Native Advisory Circle, BANAC (Simcoe/York)
- 211 Community Connection (Simcoe Muskoka)
- County of Simcoe
- NSM LHIN (Local Health Integration Network)

... New potential partner agencies ...

Coordinated Transportation Models*



Advantages:

- Transportation providers become more knowledgeable with each other
- Opportunities to share experience are identified
- Familiarity and trust develops
- Sets the stage for greater coordination of services (if warranted)
- This model was successfully implemented in Wellington County

*Source: Towards Coordinated Rural Community Transportation: A Resource Document.

The CT Link Project: Community Transportation Link

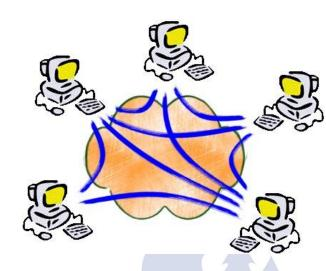


- Web-based access point for community transportation services providers to share fleet capacity
- Each agency retains client
- Identifies transportation sharing opportunities





Client's transportation needs (i.e. stretcher, bariatric)



Downtime, or 'deadhead' run

Inside the Portal



- Developed by Caredove
- Launched June 2016
- Three components:
 - 1. Information profiles for each agency
 - Logistical profiles for each agency
 - 2. Posting Exceptions
 - Generic information about the clients
 - 3. Posting Availabilities
 - Vehicle availabilities

Exceptions (basic client information) (1)

Registrant Informa	ntion			
r togion and morning				
Initials:	Please enter the client initials.			
	RS			
Language:	What is the preferred Languag	e?		
	English French	Other		
	Is an interpreter required?			
	No Yes			
Trin Information				
Trip Information				
Trip Type:	One-Way Wait for	Return		
Appointment:	2016-12-14	9:00am	1:30 hr	End Time: 10:30am
	D (/ 11)	Start Time	Duration (minutes)	
	Date (yyyy-mm-dd)	Start Time	Daration (minutes)	

Exceptions (basic client information) (2)

Pick-up Location:	341 North Forest Crescent, Oril	lia, ON	
	Address	view on map Unit/Room #	Entry Code
Pick-up Options:	Pets	Ramps	
	✓ Stairs	Elevator	
	Lifts	Caregiver at Premises	
	Other		
Drop-off Location:	19 Memorial Avenue, Orillia, Of Address Driving Distance: 3.6km	VI L3V 5X1 view on map Unit/Room #	Entry Code
Drop-off Options:	Pets	Ramps	
	Stairs	✓ Elevator	
	Lifts	Caregiver at Premises	
	Other		
Trip Notes:	Aids - Cruches	Oxygen	
	Aids - Wheeled Walker	> 250 lbs	
	Aids - Wheelchair (manual)	Aids - Cane	

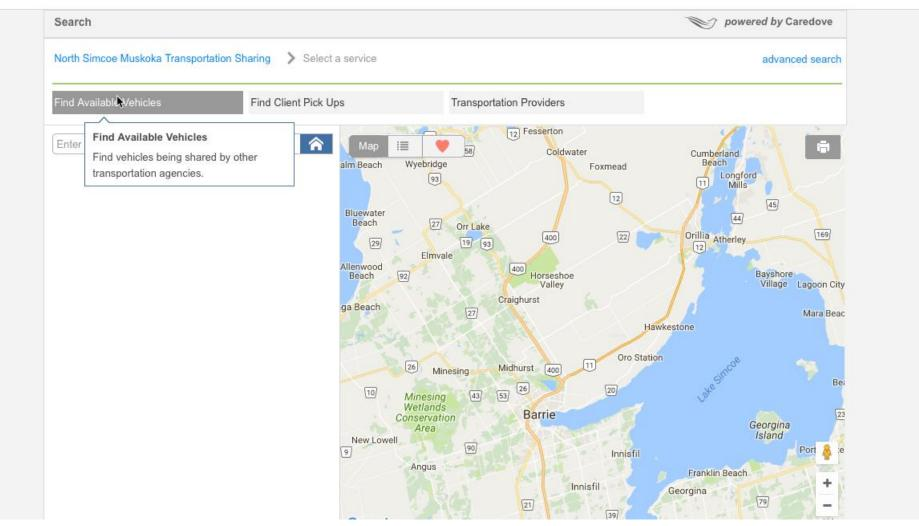
Exceptions (basic client information) (3)

Trip Notes:	Aids - Cruches	Oxygen		
	✓ Aids - Wheeled Walker	> 250 lbs		
	Aids - Wheelchair (manual)	Aids - Cane		
	Aids - Wheelchair (powerd)	Aids - Standard Walker		
	☐ DNR ▶			
Additional Information				
Documentation:	Additional documentation can be helpful for this booking. It may be sent online through Caredove, or separately via other methods (e.g.fax)			
	Select Files			
Send Method:	This form will be submitted online throug	gh Caredove. Are you sending any additional information by another method?		
	No - Online Submission Only	Yes - Fax		
◀ Back	✓ Finish Cancel			

Sign Out

My Account





Login Page

Search

My Listings

My Calendars

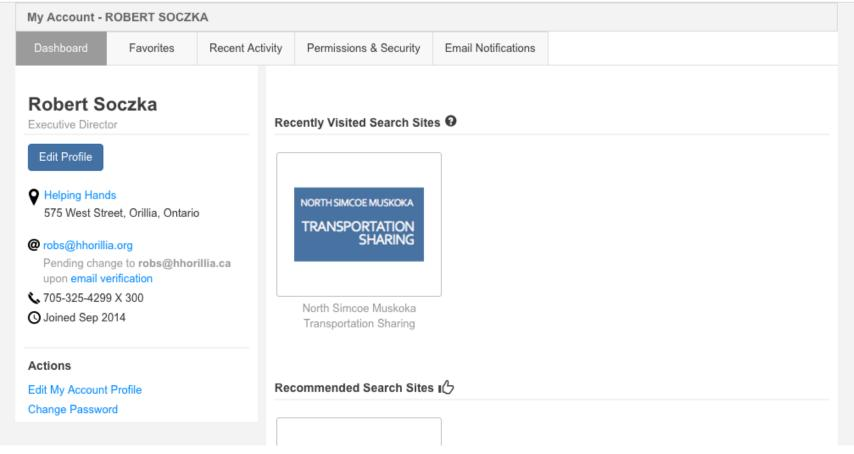
My Referrals

Welcome Robert Soczka



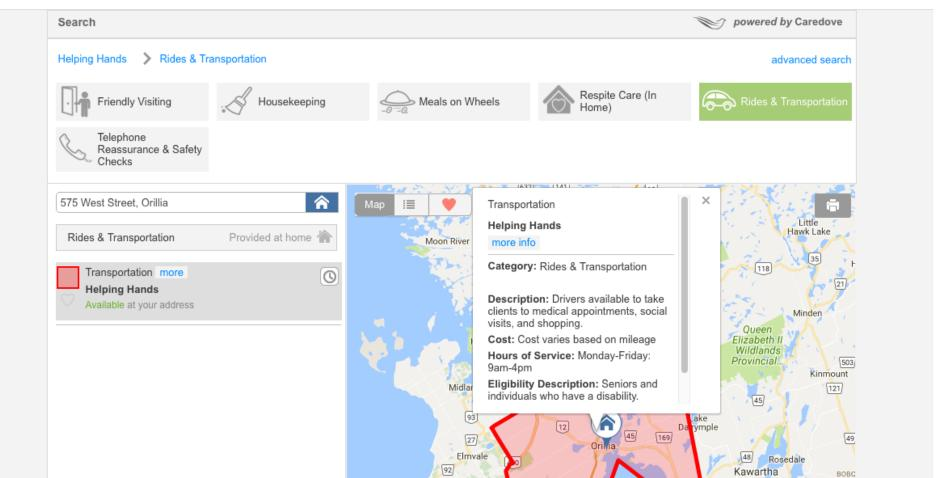
Sign Out





Agency Profile

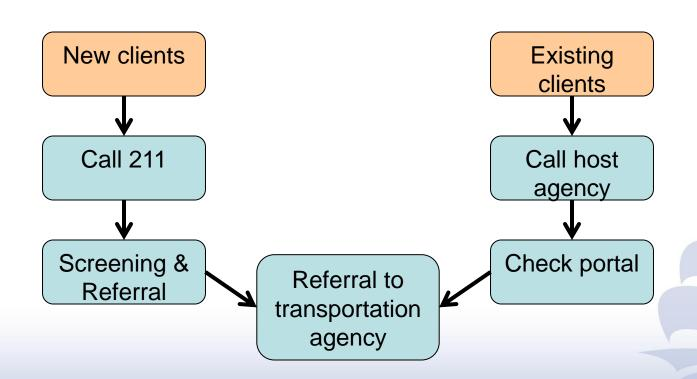




Voluntary Cooperation Model



Community Connection 211 provides a point of entry for transportation services for individuals who are not currently associated to a community agency (i.e. "new clients"), information, and referrals



CT Link Utilization



As of November 25, 2016 (~ 5 months)

- Vehicle availability & client ride pickups shared in portal: 137
 - Available vehicle events shared in portal = 96
 - Client In Need of Rides shared = 41
- Current Vehicles Available = 23
- Rides Completed = 14

Key Principles



- Autonomy
- People-Centred
- Quality
- Strengths-based
- Maximizing existing resources
- Agencies retain autonomy
- Partnerships and collaboration
- Communication
- Service consistency
- System-wide metrics

Lessons Learned



- Communications strategy
 - Internal
 - External: Multiple audience/target groups
- Project Management
 - Clearly defined roles
 - Subject matter experts
- Data Sharing / Service Agreements
 - Privacy
 - Standardized Protocols
 - Common Intake Form
- Change management

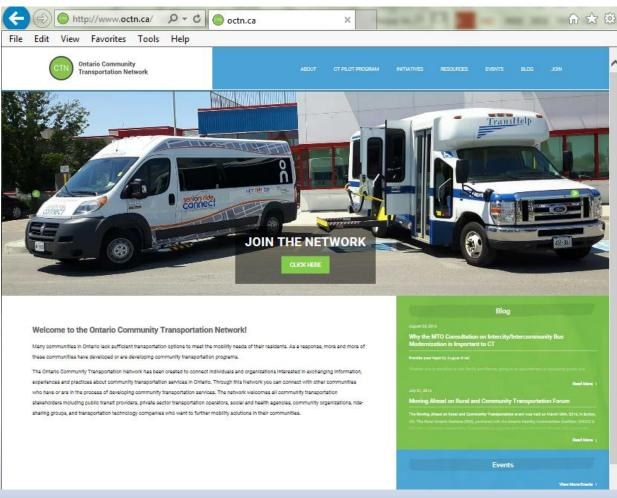
Next Steps



- * Sustainability
- * Scaling
- * Networks



www.octn.ca



Contact Info



simcoe.ca/transportationpartnerships

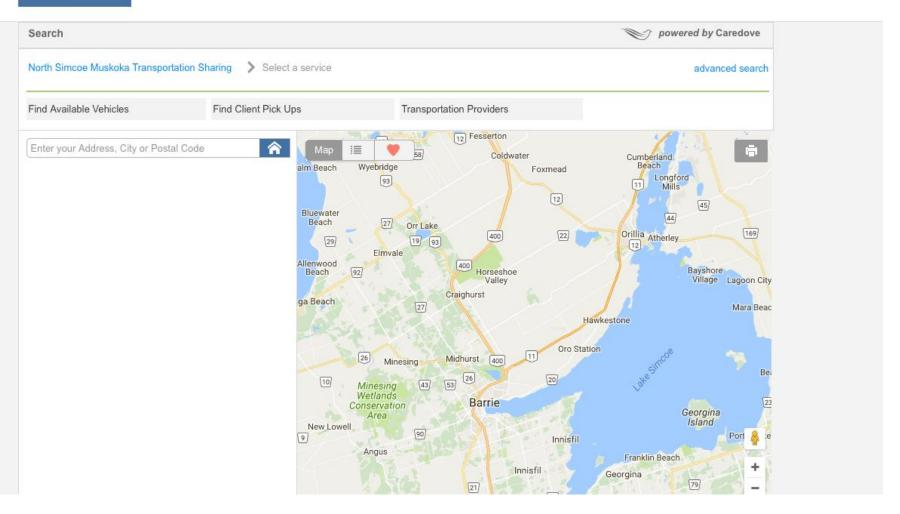
Irena Pozgaj-Jones
Program Supervisor, County of Simcoe irena.pozgaj-jones@simcoe.ca

Rob Soczka
Executive Director, Helping Hands
robs@hhorillia.ca



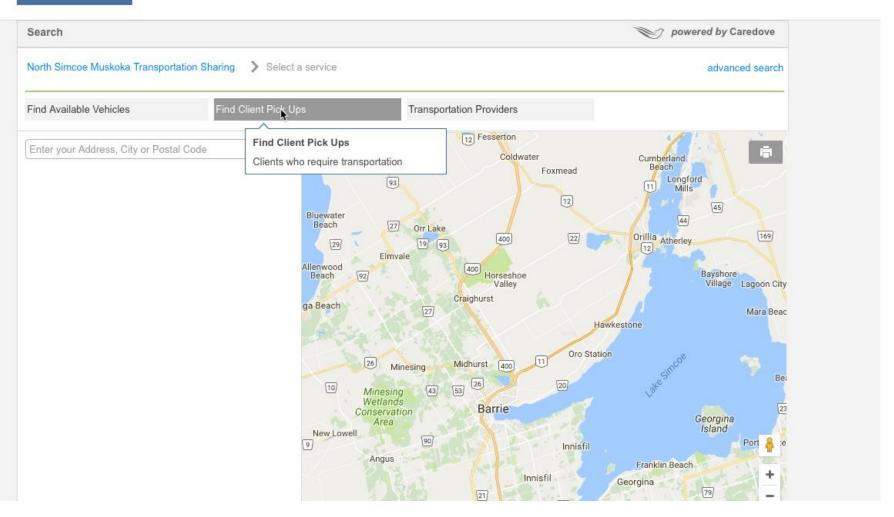
Additional Portal Screenshots

Custom Sharing Porta





Find Clients in Need

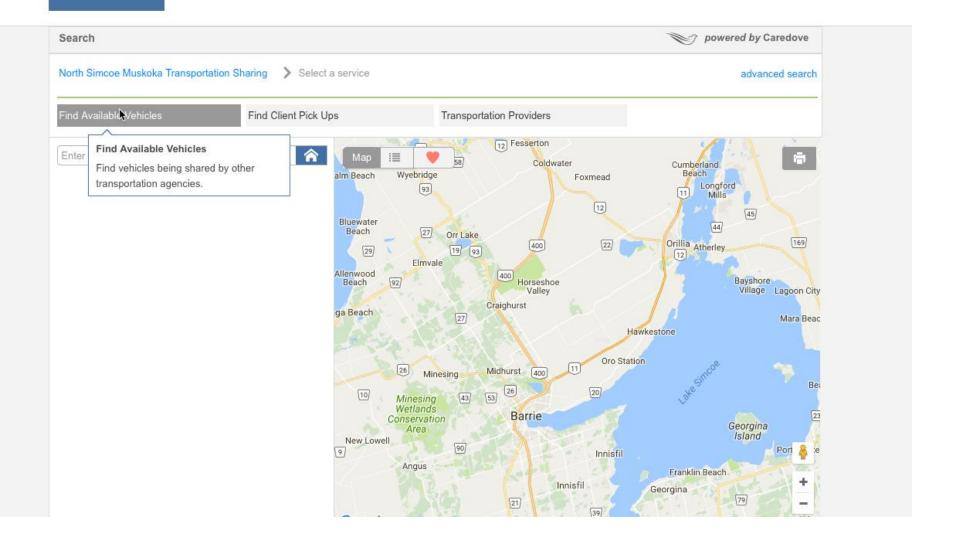


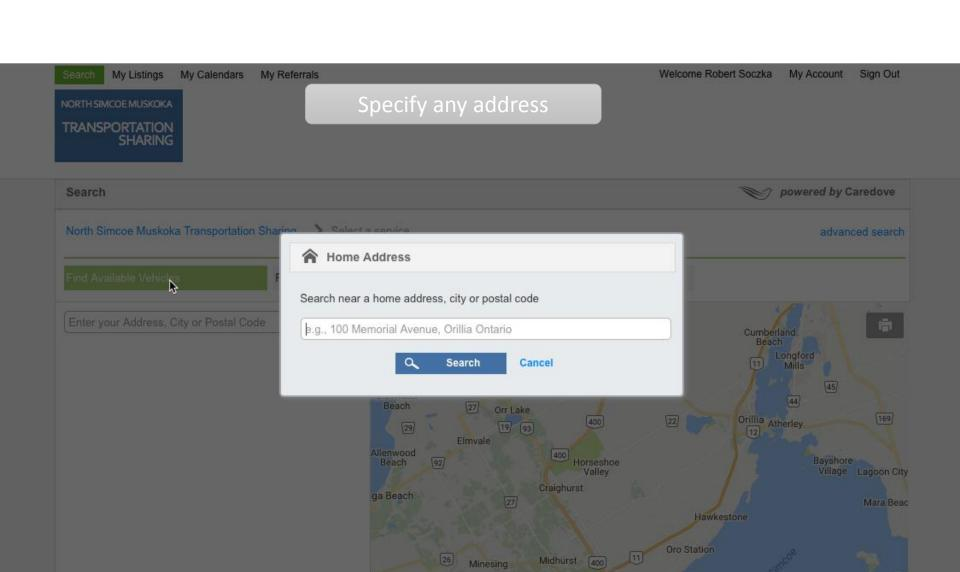
ind Idle Vehicles

Welcome Robert Soczka

My Account

Sign Out





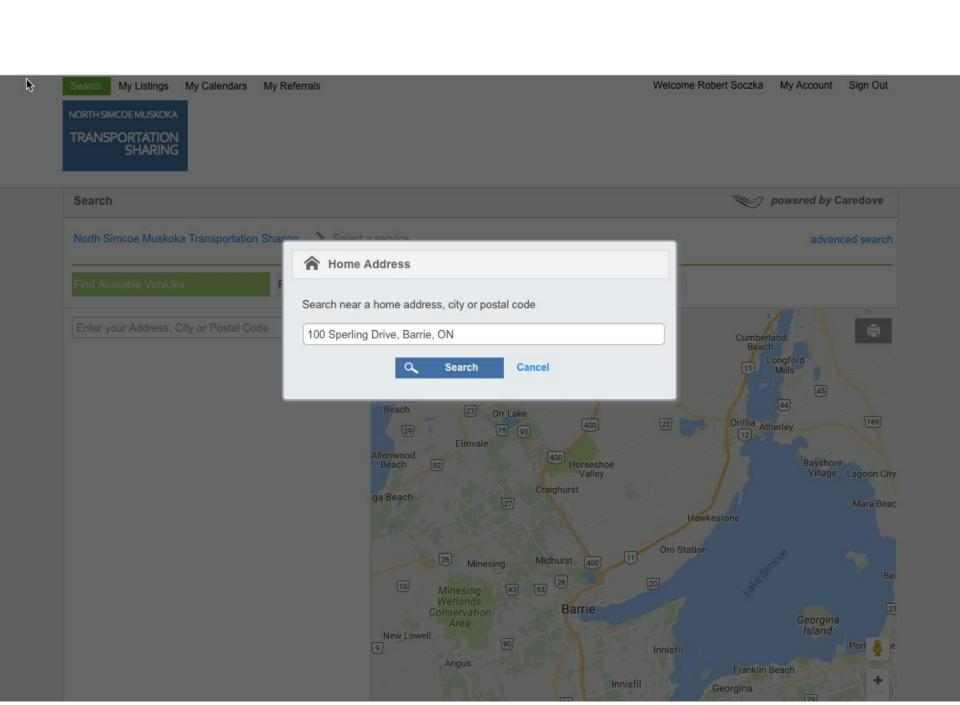
New Lowell

Angus

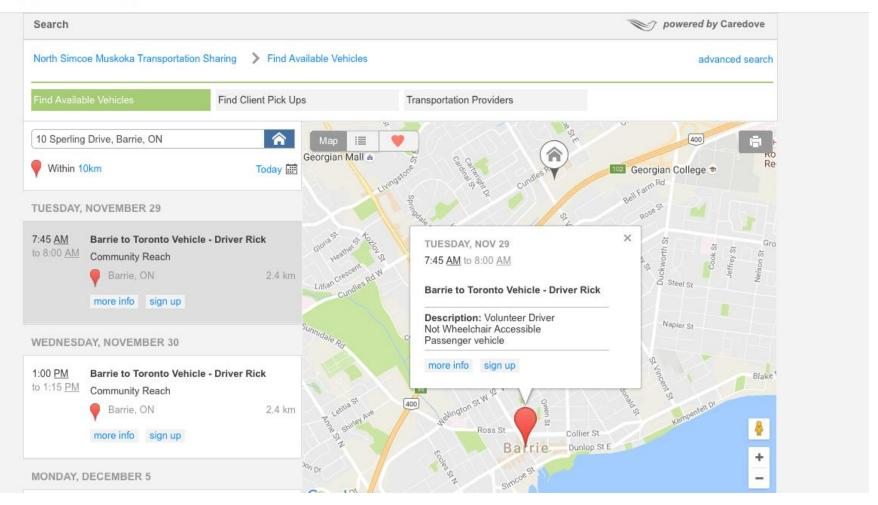
Barrie

Innisfil

Georgina Island



Get vehicle description



1. Service Information	2. Fill Form	3. Finish
Registrant Informa	tion	Intake Form
Initials:	Please enter the client initials.	
	RS	
Language:	What is the preferred Language?	
	English	
	Is an interpreter required?	
	No	
rip Information		
Trip Type:	One-Way Wait for Return Wait for Call	
Appointment:	2016-12-14 = 9:00am	1:30 hr End Time: 10:30am
	Date (yyyy-mm-dd) Start Time	Duration (minutes)
Pick-up Location:	341 North Forest Crescent, Orillia, ON	
	Address view on map Ui	nit/Room # Entry Code

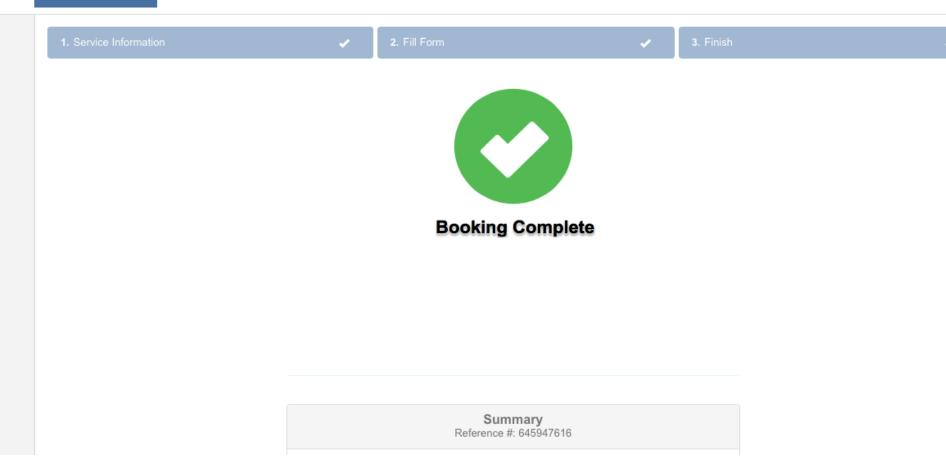
Pick-up Location:	341 North Forest Crescent, Or	illia, ON	
	Address	view on map Unit/Room #	Entry Code
Pick-up Options:	Pets	Pampa	Intake Form
Pick-up Options.		Ramps	
	✓ Stairs	Elevator	
	Lifts	Caregiver at Premises	
	Other		
Drop-off Location:	19 Memorial Avenue, Orillia, C	N L3V 5X1	
	Address	view on map Unit/Room #	Entry Code
	Driving Distance: 3.6km		
Drop-off Options:	Pets	Ramps	
	Stairs	✓ Elevator	
	Lifts	Caregiver at Premises	
	Other		
Trip Notes:	Aids - Cruches	Oxygen	
	_		
	Aids - Wheeled Walker	> 250 lbs	
	Aids - Wheelchair (manual)	Aids - Cane	

Trip Notes:	Aids - Cruches	Oxygen		
	✓ Aids - Wheeled Walker	> 250 lbs		
	Aids - Wheelchair (manual)	☐ Aids - Cane Intake Form		
	Aids - Wheelchair (powerd)	Aids - Standard Walker		
	□ DNR			
Additional Information				
Documentation:	Additional documentation can be helpful for this booking. It may be sent online through Caredove, or separately via other methods (e.g.fax)			
	Select Files			
Send Method:		Caredove. Are you sending any additional information by another method?		
■ Back	✓ Cancel			



NORTH SIMCOE MUSKOKA
TRANSPORTATION
SHARING

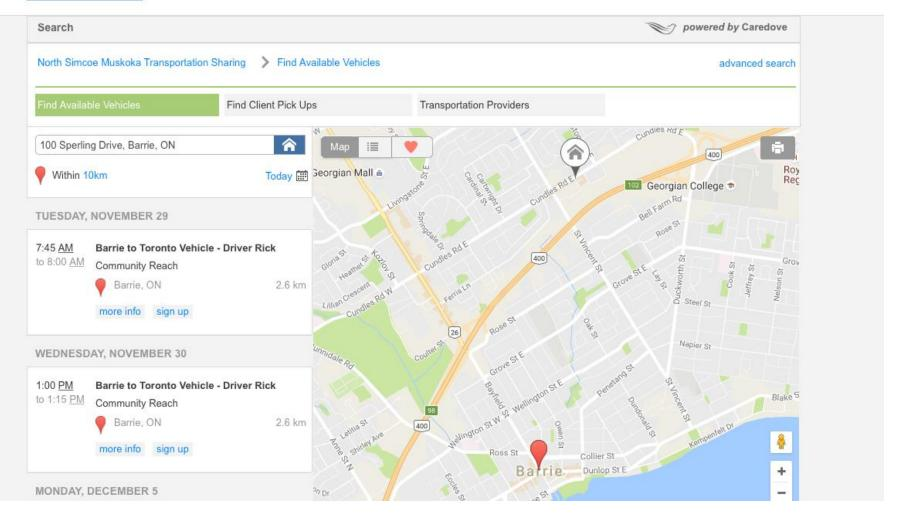
Complete- Agency Notified





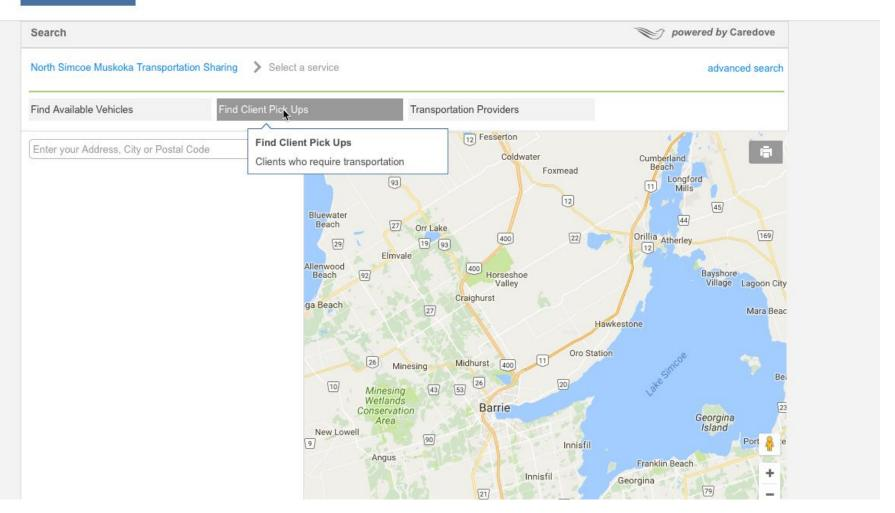
My Listings

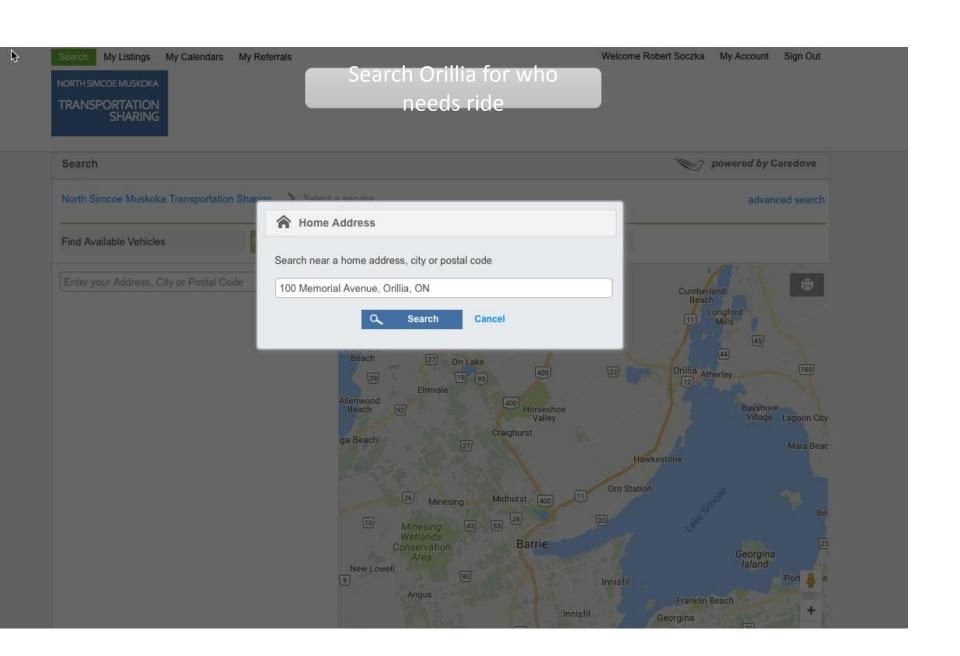
Shows all Shared vehicles





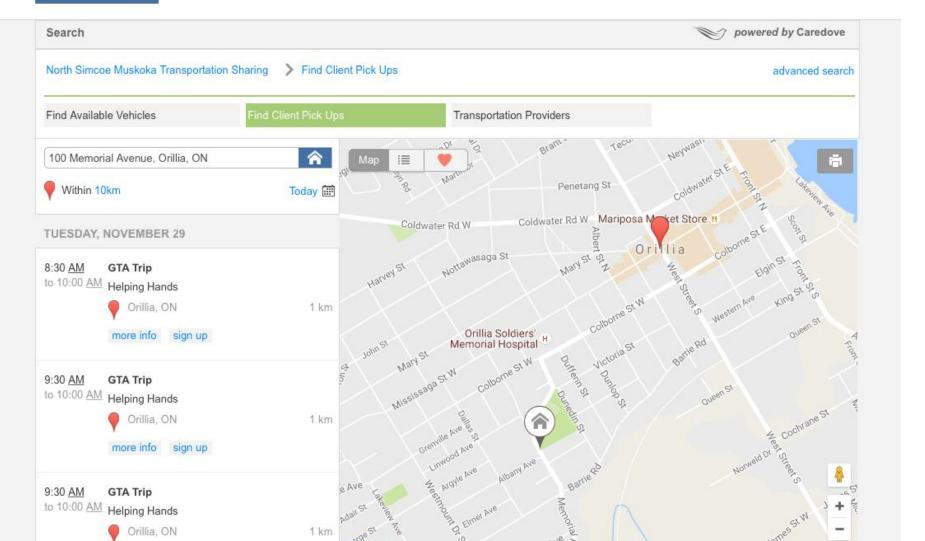
Filling a Client Ride Request



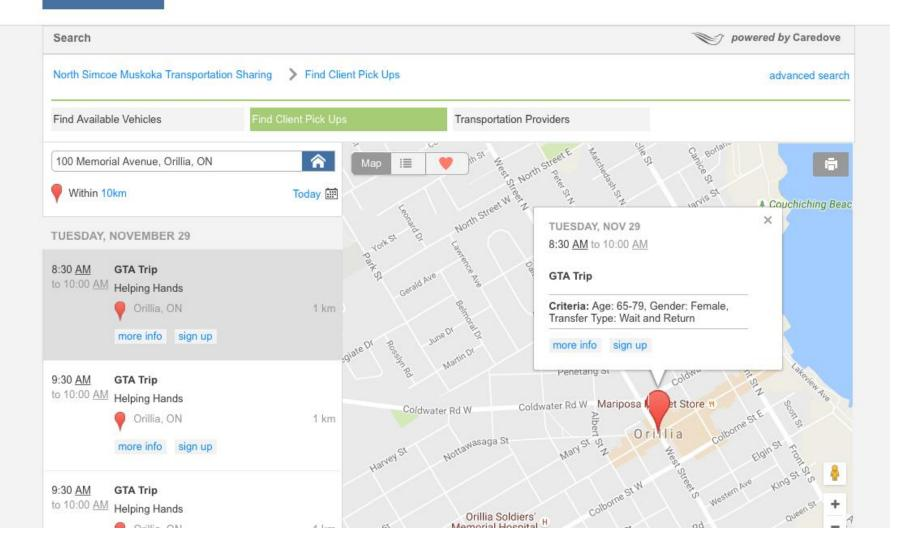


My Referrals

Untilled rides, by day and destination



View Client Details





Proceed to Fill Ride

1. Service Information 2. Fill Form 3. Finish Service Information GTA Trip Service: Category: Client Pick Up Organization: Helping Hands Tuesday, November 29 2016, 8:30am - 10:00am Timeslot: Provided By: Craig Jones, Coordinator of Transportation Shelley Gordon, Scheduler Orillia, ON Location: This timeslot is available for the home address 100 Memorial Avenue, Orillia, ON (map) Referral Options: Individual Otherwise Not Serviced Cancel Next

NORTH SIMCOE MUSKOKA

TRANSPORTATION SHARING

Search My Listings My Calendars My Referrals

Share Driver and Vehicle Details

1. Service Information	✓	2. Fill Form		3. Finish
Registrant Information				
Driver Name:	Enter driver name.			
	John Smith			
Health Information				
	Vehicle details, volunteer/paid driver	, wheelchair enabled, certifications, etc.		
Send Method:	This form will be submitted online th No - Online Submission Only	rough Caredove. Are you sending any addi	tional information by	another method?
◀ Back	Finish Cancel			

Select Language



NORTH SIMCOE MUSKOKA
TRANSPORTATION
SHARING

Complete- Agency Notified

